

Lower Thames Crossing

1.4 Navigation Document

(Tracked changes version)

Formatted: Font: 20 pt

Deleted: Formatted: Font: 20 pt, Bold

APFP Regulation 5(2)(q)

Infrastructure Planning (Applications: Prescribed Forms and Procedure) Regulations 2009

Volume 1

DATE: December 2022

Planning Inspectorate Scheme Ref: TR010032 Application Document Ref: TR010032/APP/1.4

VERSION: 2.0

Revision History

Version	Date	Submitted at
1.0	31 October 2022	DCO Application
2.0	19 December 2022	Response to advice provided under section 51 of the Planning Act 2008 by the Planning Inspectorate

i

Planning Inspectorate Scheme Ref: TR010032 Application Document Ref: TR010032/APP/1.4 DATE: December 2022

Uncontrolled when printed – Copyright © 2022 National Highways Limited – all rights reserved

	Lower Thames Crossing	Deleted: ¶
	1.4 Navigation Document	
	List of contents	
	Page number	
1	Introduction1	
	1.1 Purpose of this document1	
	1.2 Master document list1	
▼		Deleted: 1 Introduction 1¶ 1.1 Purpose of this document 1¶ 1.2 Master document list 1¶

Volume 1

Lower Thames Crossing - 1.4 Navigation Document

•

ii

Lower Thames Crossing – 1.4 Navigation Document	Volume 1
List of tables	

Page number

Table 1.1 Document Navigation	1
Table 1.2 Master Document List	3

Deleted: Table 1.1 Document Navigation 1¶ Table 1.2 Master Document List 3¶

1 Introduction

1.1 Purpose of this document

- 1.1.1 This document provides a guide to National Highways' A122 Lower Thames Crossing (the Project) Development Consent Order (DCO) application.
- 1.1.2 This is a live document that will be updated throughout the examination period and submitted for each deadline.

1.2 Master document list

- 1.2.1 The master document list at <u>Table 1.2</u>, provides a full list of all documents submitted to date, indicating the latest version and if applicable, where a document has been superseded.
- 1.2.2 For ease of navigation the documents are grouped by volumes as listed within <u>Table 1.1</u>,

Volume	Content
1 Application Form / Information / Background	The completed application form, cover letter and section 55 acceptance of applications checklist, introduction to the application, navigation document and electronic application index.
2 Plans / Drawings / Sections	These include plans that illustrate the location of the Project; the land that will be acquired or used (land plans); Crown land; special category land; the general arrangements; proposed works (works plans); rights of way and access; streets subject to temporary restrictions of use; engineering drawings and sections; traffic regulation measures; classification of roads; tunnel area; structures; river restrictions; tunnel limits of deviation; drainage; temporary works; hedgerows and tree preservation order.
3 Draft Development Consent Order	This is the document that sets out the legal powers that the Applicant is seeking to enable it to build, operate and maintain the Project, together with the Explanatory Memorandum explaining the provisions of the DCO. This volume also includes the Consents and Agreements Position Statement which sets out the strategy for obtaining the consents and associated agreements needed to implement the proposed Project, as well as a validation report for the drafting of the DCO.
4 Compulsory Acquisition Information	Documents setting out in tabular form the land to be acquired or used, reports justifying the seeking of compulsory acquisition powers over this land and evidence to support the availability of funding to deliver the Project (including the Funding Statement, Book of Reference and Statement of Reasons).
5 Consultation and engagement	The Consultation Report sets out the methodology and outcomes of the consultation undertaken between 2016 and 2022 and how responses to the consultations have been taken into account. This volume also includes the Statement of Engagement, Statement of

Table 1.1 Document Navigation

Planning Inspectorate Scheme Ref: TR010032 Application Document Ref: TR010032/APP/1.4 DATE: December 2022 1 Uncontrolled when printed – Copyright © 2022 National Highways Limited – all rights reserved Deleted: Table 1.2

Deleted: Table 1.1

Volume 1

Lower Thames Crossing - 1.4 Navigation Document

Vol	ume	1
-----	-----	---

Volume	Content
	Commonality, Statements of Common Ground and Statement responding to Local Authority stated positions on Adequacy of Consultation.
6 Environmental Impact Assessment (EIA) Information	The Environmental Statement: an assessment of the likely significant effects (both positive and negative) of the Project on the environment and a description of mitigation measures proposed to reduce any negative effects. This volume includes other environment related documents including the Non-Technical Summary, Code of Construction Practice including the Register of Environmental Actions and Commitments, outline Site Waste Management Plan, outline Materials Handling Plan, Water Framework Directive Assessment, Flood Risk Assessment, Scoping Opinion and Responses, Habitats Regulations Assessment - Screening Report and Statement to Inform an Appropriate Assessment, Statement of Statutory Nuisance and outline Landscape and Ecology Management Plan. Plans showing environmental features and proposed mitigation are also included.
7 Other Documents	Additional documents that support the DCO application; these are not legally required but provide useful information on the case for the Project. These include the Need for the Project, Planning Statement, Section 106 Agreements – Head of Terms, Project Design Report, Design Principles, Road User Charging Statement, Combined Modelling and Appraisal Report, Traffic Forecasts Non- Technical Summary, Transport Assessment, Health and Equalities Impact Assessment, Sustainability Statement, Wider Network Impacts Management and Monitoring Plan, Framework Construction Travel Plan, outline Traffic Management Plan for Construction, Preliminary Navigational Risk Assessment, Community Impact Report, Interrelationships with other Nationally Significant Infrastructure Projects and Major Development Schemes, Worker Accommodation Report, Carbon and Energy Management Plan. Benefits and Outcomes Document and Stakeholder Actions and Commitments Register.

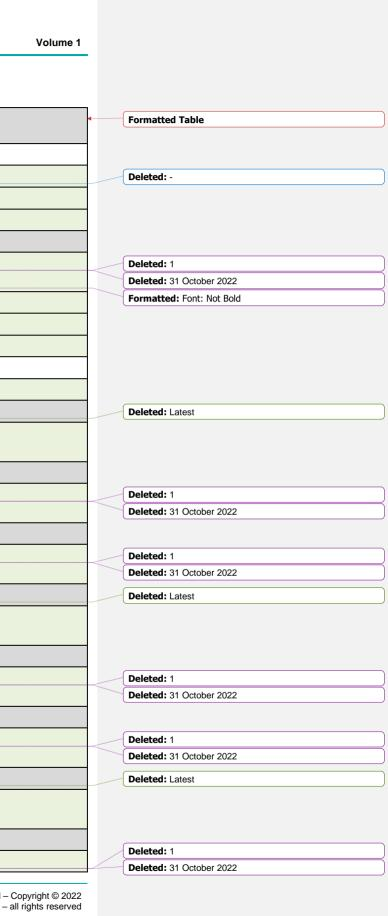
Planning Inspectorate Scheme Ref: TR010032 Application Document Ref: TR010032/APP/1.4 DATE: December 2022

Uncontrolled when printed – Copyright © 2022 National Highways Limited – all rights reserved

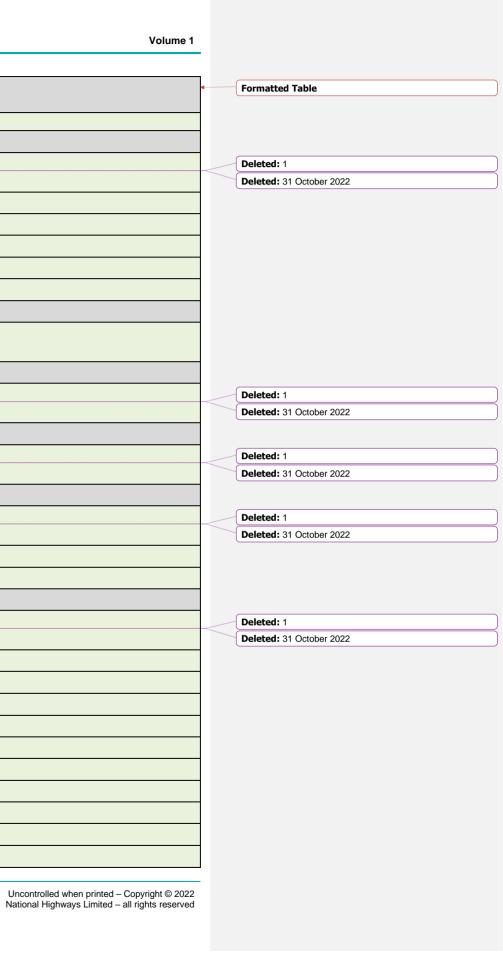
Lower Thames Crossing - 1.4 Navigation Document

Doc No.	Rev No.	PINS Ref	Version	Submission Date	Document Title
Volume 1	Applica	tion form	/ informatio	n/background	•
1.1	1	-	Latest	31 October 2022	1.1 Cover letter with Schedule 55 Checklist for the LTC Project.pdf
1.2	1	-	Latest	31 October 2022	1.2 Application form.pdf
1.3	1	-	Latest	31 October 2022	1.3 Introduction to the Application.pdf
<u>1.4</u>	<u>1</u>	±.	<u>Obsolete</u>	31 October 2022	1.4 Navigation Document.pdf
1.4	2	-	Latest	19 December 2022	1.4 Navigation Document_v2.0_tracked changes.pdf
					1.4 Navigation Document_v2.0_clean.pdf
1.5	1	-	Latest	31 October 2022	1.5 Electronic Application Index.pdf
<u>1.6</u>	<u>1</u>	± 1	Latest	19 December 2022	1.6 Errata Report.pdf
<u>1.7</u>	<u>1</u>	±.	Latest	<u>19 December 2022</u>	1.7 Gazetteer.pdf
Volume 2	Plans, c	Irawings	and section	S	
2.1	1	-	Latest	31 October 2022	2.1 Location Plan.pdf
2.2	1	-	Obsolete,	31 October 2022	2.2 Land Plans Volume A (key plan).pdf
<u>2.2</u>	<u>2</u>		Latest	<u>19 December 2022</u>	2.2 Land Plans Volume A (key plan)_v2.0_tracked changes.pdf
					2.2 Land Plans Volume A (key plan)_v2.0_clean.pdf
<u>2.2</u>	<u>1</u>	z –	<u>Obsolete</u>	<u>31 October 2022</u>	2.2 Land Plans Volume B (sheets 1 to 20).pdf
2.2	2	-	Latest	19 December 2022,	2.2 Land Plans Volume B (sheets 1 to 20) v2.0 tracked changes.pdf
					2.2 Land Plans Volume B (sheets 1 to 20)_v2.0_clean.pdf
<u>2.2</u>	<u>1</u>		<u>Obsolete</u>	<u>31 October 2022</u>	2.2 Land Plans Volume C (sheets 21 to 49).pdf
2.2	2	-	Latest	19 December 2022,	2.2 Land Plans Volume C (sheets 21 to 49)_v2.0_tracked changes.pdf
					2.2 Land Plans Volume C (sheets 21 to 49) v2.0 clean.pdf
2.3	1	-	<u>Obsolete</u>	31 October 2022	2.3 Crown Land Plans Volume A (key plan).pdf
<u>2.3</u>	2		Latest	<u>19 December 2022</u>	2.3 Crown Land Plans Volume A (key plan)_v2.0_tracked changes.pdf
					2.3 Crown Land Plans Volume A (key plan) v2.0 clean.pdf
2.3	1	2	<u>Obsolete</u>	<u>31 October 2022</u>	2.3 Crown Land Plans Volume B (sheets 1 to 20).pdf
2.3	2	-	Latest	19 December 2022,	2.3 Crown Land Plans Volume B (sheets 1 to 20)_v2.0_tracked changes.pdf 2.3 Crown Land Plans Volume B (sheets 1 to 20)_v2.0_clean.pdf
2.2	1		Obsolete	31 October 2022	2.3 Crown Land Plans Volume C (sheets 21 to 49).pdf
<u>2.3</u> 2.3	<u> </u>	=			2.3 Crown Land Plans Volume C (sheets 21 to 49)_v2.0_tracked changes.pdf
2.3	2	-	Latest	<u>19 December 2022</u>	2.3 Crown Land Plans Volume C (sheets 21 to 49) v2.0 clean.pdf
2.4	1	_	Obsolete,	31 October 2022	2.4 Special Category Land Plans Volume A (key plan).pdf
<u>2.4</u>	2	-	Latest	19 December 2022	2.4 Special Category Land Plans Volume A (key plan), v2.0 tracked changes.pdf
<u></u>	-	-	<u></u>		2.4 Special Category Land Plans Volume A (key plan)_v2.0_clean.pdf
<u>2.4</u>	1	-	Obsolete	31 October 2022	2.4 Special Category Land Plans Volume B (sheets 1 to 20).pdf
2.4	2	_	Latest	19 December 2022,	2.4 Special Category Land Plans Volume B (sheets 1 to 20) v2.0 tracked changes.pdf

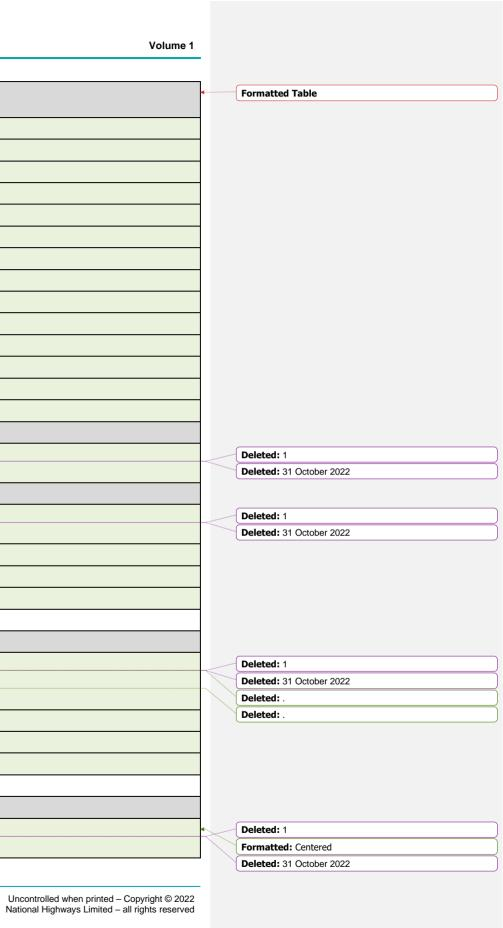
Table 1.2 Master Document List



Doc No.	Rev No.	PINS Ref	Version	Submission Date	Document Title
					2.4 Special Category Land Plans Volume B (sheets 1 to 20) v2.0 clean.pdf
<u>2.4</u>	<u>1</u>		Obsolete	31 October 2022	2.4 Special Category Land Plans Volume C (sheets 21 to 49).pdf
2.4	2	-	Latest	<u>,19 December 2022</u>	2.4 Special Category Land Plans Volume C (sheets 21 to 49)_v2.0_tracked changes.pdf
~ -					2.4 Special Category Land Plans Volume C (sheets 21 to 49)_v2.0_clean.pdf
2.5	1	-	Latest	31 October 2022	2.5 General Arrangement Plans Volume A (key plan).pdf
2.5	1	-	Latest	31 October 2022	2.5 General Arrangement Plans Volume B (sheets 1 to 20).pdf
2.5	1	-	Latest	31 October 2022	2.5 General Arrangement Plans Volume C (sheets 21 to 49).pdf
2.6	1	-	Latest	31 October 2022	2.6 Works Plans Volume A Composite (key plan).pdf
2.6	1	-	Latest	31 October 2022	2.6 Works Plans Volume A Utilities (key plan).pdf
2.6	1	-	Obsolete	31 October 2022	2.6 Works Plans Volume B Composite (sheets 1 to 20).pdf
2.6	2	-	Latest	19 December 2022	2.6 Works Plans Volume B Composite (sheets 1 to 20)_v2.0_tracked changes.pdf2.6 Works Plans Volume B Composite (sheets 1 to 20)_v2.0_clean.pdf
<u>2.6</u>	<u>1</u>		<u>Obsolete</u>	31 October 2022	2.6 Works Plans Volume B Utilities (sheets 1 to 20).pdf
2.6	2	-	Latest	19 December 2022	2.6 Works Plans Volume B Utilities (sheets 1 to 20)_v2.0_tracked changes.pdf
					2.6 Works Plans Volume B Utilities (sheets 1 to 20)_v2.0_clean.pdf
<u>2.6</u>	<u>1</u>	E .	<u>Obsolete</u>	31 October 2022	2.6 Works Plans Volume C Composite (sheets 21 to 49).pdf
2.6	2	-	Latest	<u>19 December 2022</u>	2.6 Works Plans Volume C Composite (sheets 21 to 49) v2.0 tracked changes.pdf 2.6 Works Plans Volume C Composite (sheets 21 to 49) v2.0 clean.pdf
<u>2.6</u>	1		Obsolete	31 October 2022	2.6 Works Plans Volume C Utilities (sheets 21 to 49).pdf
2.6	<u> </u>	-	Latest	<u>19 December 2022</u>	2.6 Works Plans Volume C Utilities (sheets 21 to 49) v2.0 tracked changes.pdf
2.0	<u> </u>		Laicoi		2.6 Works Plans Volume C Utilities (sheets 21 to 49)_v2.0_clean.pdf
2.7	1	-	Latest	31 October 2022	2.7 Rights of Way and Access Plans Volume A (key plan).pdf
2.7	1	-	Latest	31 October 2022	2.7 Rights of Way and Access Plans Volume B (sheets 1 to 20).pdf
2.7	<u>1</u>	=	<u>Obsolete</u>	<u>31 October 2022</u>	2.7 Rights of Way and Access Plans Volume C (sheets 21 to 49).pdf
2.7	2	-	Latest	19 December 2022,	2.7 Rights of Way and Access Plans Volume C (sheets 21 to 49)_v2.0_tracked changes.pdf
					2.7 Rights of Way and Access Plans Volume C (sheets 21 to 49)_v2.0_clean.pdf
2.8	1	-	Latest	31 October 2022	2.8 Streets Subject to Temporary Restrictions of Use Plans Volume A (key plan).pdf
2.8	1	-	Latest	31 October 2022	2.8 Streets Subject to Temporary Restrictions of Use Plans Volume B (sheets 1 to 20).pdf
2.8	1	-	Latest	31 October 2022	2.8 Streets Subject to Temporary Restrictions of Use Plans Volume C (sheets 21 to 49).pdf
2.9	1	-	Latest	31 October 2022	2.9 Engineering Drawings and Sections Volume A (A122 LTC plan and profiles).pdf
2.9	1	-	Latest	31 October 2022	2.9 Engineering Drawings and Sections Volume B (A122 LTC cross sections).pdf
2.9	1	-	Latest	31 October 2022	2.9 Engineering Drawings and Sections Volume C (A2 M2 and A2 mainline plan and profiles).pdf
2.9	1	-	Latest	31 October 2022	2.9 Engineering Drawings and Sections Volume D (A122 LTC A2 junction plan and profiles).pdf
2.9	1	-	Latest	31 October 2022	2.9 Engineering Drawings and Sections Volume E (South portal and Tilbury plan and profiles).pdf
2.9	1	-	Latest	31 October 2022	2.9 Engineering Drawings and Sections Volume F (A13 junction plan and profiles).pdf
2.9	1	-	Latest	31 October 2022	2.9 Engineering Drawings and Sections Volume G (A122 LTC M25 junction plan and profiles).pdf



Doc No.	Rev No.	PINS Ref	Version	Submission Date	Document Title
2.9	1	-	Latest	31 October 2022	2.9 Engineering Drawings and Sections Volume H (overhead diversion routes and pylon general arrangement).pdf
2.10	1	-	Latest	31 October 2022	2.10 Traffic Regulation Measures Plans Volume A (key plan).pdf
2.10	1	-	Latest	31 October 2022	2.10 Traffic Regulation Measures Plans Volume B (sheets 1 to 20).pdf
2.10	1	-	Latest	31 October 2022	2.10 Traffic Regulation Measures Plans Volume C (sheets 21 to 49).pdf
2.11	1	-	Latest	31 October 2022	2.11 Classification of Roads Plans.pdf
2.12	1	-	Latest	31 October 2022	2.12 Tunnel Area Plan.pdf
2.13	1	-	Latest	31 October 2022	2.13 Structures Plans Volume A (key plan and sheets 1 to 11).pdf
2.13	1	-	Latest	31 October 2022	2.13 Structures Plans Volume B (sheets 12 to 79).pdf
2.14	1	-	Latest	31 October 2022	2.14 River Restrictions Plan.pdf
2.15	1	-	Latest	31 October 2022	2.15 Tunnel Limits of Deviation Plans.pdf
2.16	1	-	Latest	31 October 2022	2.16 Drainage Plans Volume A (key plan).pdf
2.16	1	-	Latest	31 October 2022	2.16 Drainage Plans Volume B (sheets 1 to 20).pdf
2.16	1	-	Latest	31 October 2022	2.16 Drainage Plans Volume C (sheets 21 to 49).pdf
2.17	1	-	Latest	31 October 2022	2.17 Temporary Works Plans Volume A (key plan).pdf
2.17	<u>1</u>	=	<u>Obsolete</u>	31 October 2022	2.17 Temporary Works Plans Volume B (sheets 1 to 20).pdf
2.17	2	-	Latest	19 December 2022	2.17 Temporary Works Plans Volume B (sheets 1 to 20)_v2.0_tracked changes.pdf
					2.17 Temporary Works Plans Volume B (sheets 1 to 20)_v2.0_clean.pdf
<u>2.17</u>	<u>1</u>		<u>Obsolete</u>	31 October 2022	2.17 Temporary Works Plans Volume C (sheets 21 to 49).pdf
2.17	2	-	Latest	19 December 2022,	2.17 Temporary Works Plans Volume C (sheets 21 to 49)_v2.0_tracked changes.pdf
					2.17 Temporary Works Plans Volume C (sheets 21 to 49) v2.0 clean.pdf
2.18	1	-	Latest	31 October 2022	2.18 Hedgerow and Tree Preservation Order Plans Volume A (key plan).pdf
2.18	1	-	Latest	31 October 2022	2.18 Hedgerow and Tree Preservation Order Plans Volume B (sheets 1 to 20).pdf
2.18	1	-	Latest	31 October 2022	2.18 Hedgerow and Tree Preservation Order Plans Volume C (sheets 21 to 49).pdf
Volume 3	Draft D	evelopme	ent Consent	Order	
<u>3.1</u>	<u>1</u>		<u>Obsolete</u>	31 October 2022	3.1 Draft Development Consent Order.pdf
3.1	2	-	Latest	<u>19 December 2022</u>	3.1 Draft Development Consent Order_v2.0_tracked changes.pdf
					3.1 Draft Development Consent Order_ v2.0_clean.pdf
			Latat		3.1 Draft Development Consent Order_v2.0_tracked changes.doc
3.2	1	-	Latest	31 October 2022	3.2 Explanatory Memorandum.pdf
3.3	1	-	Latest	31 October 2022	3.3 Consents and Agreements Position Statement.pdf
3.4	1	-	Latest	31 October 2022	3.4 Validation Report.pdf
	Compu	Isory Act	quisition Info		
<u>4.1</u>	1	Ξ	<u>Obsolete</u>	<u>31 October 2022</u>	4.1 Statement of Reasons.pdf
4.1	2	-	Latest	<u>19 December 2022,</u>	4.1 Statement of Reasons_v2.0_tracked changes.pdf
					4.1 Statement of Reasons_v2.0_clean.pdf



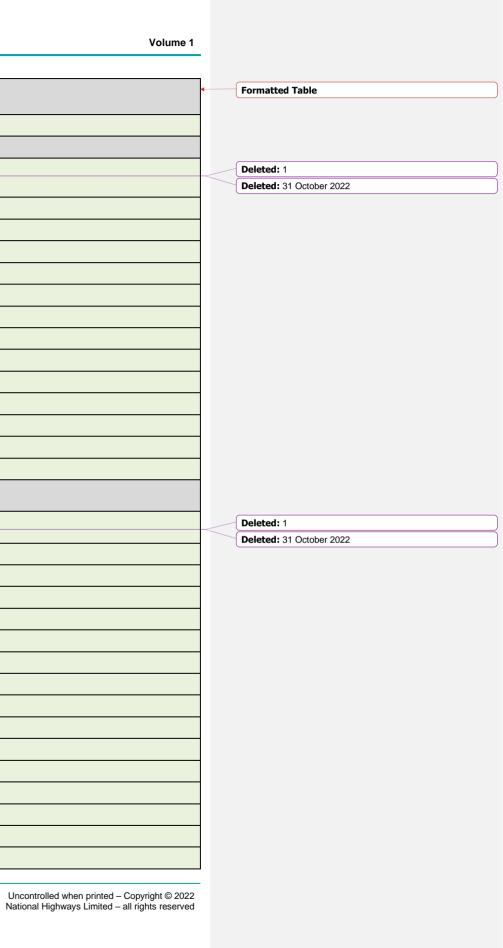
Doc No.	Rev No.	PINS Ref	Version	Submission Date	Document Title
					4.1 Statement of reasons v2.0 tracked changes.docx
					4.1 Statement of Reasons_v2.0_Annex A tracked changes.xlsx,
					4.1 Statement of Reasons v2.0 Annex A tracked changes.xlsx,
4.1	1	-	Latest	31 October 2022	4.1 Statement of Reasons - Annex C - Land Referencing Methodology.pdf
<u>4.2</u>	<u>1</u>		<u>Obsolete</u>	31 October 2022	4.2 Book of Reference.pdf
4.2	2	-	Latest	19 December 2022,	4.2 Book of Reference_v2.0_tracked changes.pdf
					4.2 Book of Reference_v2.0_clean.pdf
					4.2 Book of Reference v2.0 tracked changes.docx
	_				4.2 Book of Reference_v2.0_Parts 1 to 5 tracked changes.xlsx,
4.3	1	-	Latest	31 October 2022	4.3 Funding Statement.pdf
Volume 5	Consul	tation Re	port		
5.1	1	-	Latest	31 October 2022	5.1 Consultation Report - Part 1 of 6.pdf
5.1	1	-	Latest	31 October 2022	5.1 Consultation Report - Part 2 of 6.pdf
5.1	1	-	Latest	31 October 2022	5.1 Consultation Report - Part 3 of 6.pdf
5.1	1	-	Latest	31 October 2022	5.1 Consultation Report - Part 4 of 6.pdf
5.1	1	-	Latest	31 October 2022	5.1 Consultation Report - Part 5 of 6.pdf
5.1	1	-	Latest	31 October 2022	5.1 Consultation Report - Part 6 of 6.pdf
5.1	1	-	Latest	31 October 2022	5.1 Consultation Report - Appendix A - Compliance checklist.pdf
5.1	1	-	Latest	31 October 2022	5.1 Consultation Report - Appendix B - Copies of non-statutory consultation material.pdf
5.1	1	-	Latest	31 October 2022	5.1 Consultation Report - Appendix C - The Infrastructure Planning (EIA) Regulations 2017 Regulation 8(1) letter to the Planning Inspectorate acknowledgement.pdf
5.1	1	-	Latest	31 October 2022	5.1 Consultation Report - Appendix D - Copy of the draft Statement of Community Consultation provided to local authorities.pdf
5.1	1	-	Latest	31 October 2022	5.1 Consultation Report - Appendix E - Letter to local authorities beginning consultation on the Statement of Community Consultation.pdf
5.1	1	-	Latest	31 October 2022	5.1 Consultation Report - Appendix F - Responses from local authorities on the draft Statement of Community Consultation and an explanation National Highways had regard to those responses.pdf
5.1	1	-	Latest	31 October 2022	5.1 Consultation Report - Appendix G - Published Statement of Community Consultation and compliance checklist.pdf
5.1	1	-	Latest	31 October 2022	5.1 Consultation Report - Appendix H - List of prescribed consultees identified and consulted.pdf
5.1	1	-	Latest	31 October 2022	5.1 Consultation Report - Appendix I - List of all respondents to statutory consultation.pdf
5.1	1	-	Latest	31 October 2022	5.1 Consultation Report - Appendix J - List of persons with an interest in land consulted under section 42 and records of undeliverable sectio mail.pdf
5.1	1	-	Latest	31 October 2022	5.1 Consultation Report - Appendix K - S42 Letters and enclosures.pdf
5.1	1	-	Latest	31 October 2022	5.1 Consultation Report - Appendix L - S46 Letter sent to the Planning Inspectorate and their letter of acknowledgement.pdf
5.1	1	-	Latest	31 October 2022	5.1 Consultation Report - Appendix M - Statutory consultation material.pdf
5.1	1	-	Latest	31 October 2022	5.1 Consultation Report - Appendix N - Section 47 and section 48 newspaper notices.pdf
5.1	1	-	Latest	31 October 2022	5.1 Consultation Report - Appendix O - List of any additional consultees.pdf
5.1					N/A – Appendix P not used



oc No.	Rev No.	PINS Ref	Version	Submission Date	Document Title	
	1	-	Latest	31 October 2022	5.1 Consultation Report - Appendix Q - Supplementary Consultation material.pdf	
	1	-	Latest	31 October 2022	5.1 Consultation Report - Appendix R - Design refinement consultation material.pdf	
	1	-	Latest	31 October 2022	5.1 Consultation Report - Appendix S - Community impacts consultation material.pdf	
	1	-	Latest	31 October 2022	5.1 Consultation Report - Appendix T - Local refinement consultation material.pdf	
	1	-	Latest	31 October 2022	5.1 Consultation Report - Appendix U - Traverse's summary reports of consultation responses.pdf	
	1	-	Latest	31 October 2022	5.1 Consultation Report - Appendix V - Adequacy of Consultation Representations.pdf	
	1	-	Latest	31 October 2022	5.2 Statement of Engagement.pdf	
}	1	-	Latest	31 October 2022	5.3 Statement of Commonality.pdf	
1	1	-	Latest	31 October 2022	5.4 Statements of Common Ground.pdf	
4.1.1	1	-	Latest	31 October 2022	5.4.1.1 Statement of Common Ground between (1) National Highways and (2) the Environment Agency.pdf	
.1.2	1	-	Latest	31 October 2022	5.4.1.2 Statement of Common Ground between (1) National Highways and (2) the Forestry Commission.pdf	
.1.3	1	-	Latest	31 October 2022	5.4.1.3 Statement of Common Ground between (1) National Highways and (2) Historic England.pdf	
1.1.4	1	-	Latest	31 October 2022	5.4.1.4 Statement of Common Ground between (1) National Highways and (2) Kent Downs AONB Unit.pdf	
.1.5	1	-	Latest	31 October 2022	5.4.1.5 Statement of Common Ground between (1) National Highways and (2) the Marine Management Organisation.pdf	
1.1.6	1	-	Latest	31 October 2022	5.4.1.6 Statement of Common Ground between (1) National Highways and (2) Natural England.pdf	
1.1.7	1	-	Latest	31 October 2022	5.4.1.7 Statement of Common Ground between (1) National Highways and (2) Port of London Authority.pdf	
4.2.1	1	_	Latest	31 October 2022	5.4.2.1 Statement of Common Ground between (1) National Highways and (2) DP World London Gateway.pdf	
4.2.2	1	-	Latest	31 October 2022	5.4.2.2 Statement of Common Ground between (1) National Highways and (2) Port of Tilbury London Limited.pdf	
.2.3	1	<u> </u>	Latest	31 October 2022	5.4.2.3 Statement of Common Ground between (1) National Highways and (2) Thurrock Power Limited.pdf	
.3.1	·		Latoot		N/A	
.3.2	1	<u> </u>	Latest	31 October 2022	5.4.3.2 Statement of Common Ground between (1) National Highways and (2) Barking Power Limited.pdf	
1.3.3	1		Latest	31 October 2022	5.4.3.3 Statement of Common Ground between (1) National Highways and (2) Cadent Gas Limited.pdf	
4.3.4	1	_	Latest	31 October 2022	5.4.3.4 Statement of Common Ground between (1) National Highways and (2) Cadent Cas Linned.pdf	
.3.4	1	-	Latest	31 October 2022	N/A	
.3.5	1	-	Latest	31 October 2022	5.4.3.6 Statement of Common Ground between (1) National Highways and (2) Essex & Suffolk Water.pdf	
		-	Latest		N/A	
.3.7	1		Lataat	31 October 2022	5.4.3.8 Statement of Common Ground between (1) National Highways and (2) EXA Infrastructure.pdf	
1.3.8	1	-	Latest			
1.3.9	1	-	Latest	31 October 2022	5.4.3.9 Statement of Common Ground between (1) National Highways and (2) the Health and Safety Executive.pdf	
4.3.10		-	Latest	31 October 2022	5.4.3.10 Statement of Common Ground between (1) National Highways and (2) HS1 Limited.pdf	
4.3.11	1	-	Latest	31 October 2022	N/A N/A	
4.3.12	1	-	Latest	31 October 2022	N/A N/A	
4.3.13	1	-	Latest	31 October 2022		
4.3.14	1	-	Latest	31 October 2022	5.4.3.14 Statement of Common Ground between (1) National Highways and (2) Network Rail Infrastructure Limited.pdf	
.4.3.15	1	-	Latest	31 October 2022	5.4.3.15 Statement of Common Ground between (1) National Highways and (2) NextGen Access.pdf	

oc No.	Rev No.	PINS Ref	Version	Submission Date	Document Title	Formatted Table
.3.16	1	-	Latest	31 October 2022	5.4.3.16 Statement of Common Ground between (1) National Highways and (2) Openreach Limited.pdf	
4.3.17	1	-	Latest	31 October 2022	5.4.3.17 Statement of Common Ground between (1) National Highways and (2) Royal Mail.pdf	
4.3.18	1	-	Latest	31 October 2022	5.4.3.18 Statement of Common Ground between (1) National Highways and (2) Southern Gas Networks plc.pdf	
.4.3.19					N/A	
4.3.20					N/A	
4.3.21	1	-	Latest	31 October 2022	5.4.3.21 Statement of Common Ground between (1) National Highways and (2) UK Power Networks.pdf	
4.3.22	1	-	Latest	31 October 2022	5.4.3.22 Statement of Common Ground between (1) National Highways and (2) Verizon UK Ltd.pdf	
.4.3.23	1	-	Latest	31 October 2022	5.4.3.23 Statement of Common Ground between (1) National Highways and (2) Virgin Media Limited.pdf	
4.3.24	1	-	Latest	31 October 2022	5.4.3.24 Statement of Common Ground between (1) National Highways and (2) Vodafone Limited.pdf	
.4.3.25	1	-	Latest	31 October 2022	5.4.3.25 Statement of Common Ground between (1) National Highways and (2) Zayo Group UK Limited.pdf	
5.4.4.1	1	-	Latest	31 October 2022	5.4.4.1 Statement of Common Ground between (1) National Highways and (2) Basildon Council.pdf	
5.4.4.2	1	-	Latest	31 October 2022	5.4.4.2 Statement of Common Ground between (1) National Highways and (2) Brentwood Borough Council.pdf	
.4.4.3	1	-	Latest	31 October 2022	5.4.4.3 Statement of Common Ground between (1) National Highways and (2) Dartford Borough Council.pdf	
4.4.4					N/A	
4.4.5	1	-	Latest	31 October 2022	5.4.4.5 Statement of Common Ground between (1) National Highways and (2) Essex County Council.pdf	
4.4.6	1	-	Latest	31 October 2022	5.4.4.6 Statement of Common Ground between (1) National Highways and (2) Gravesham Borough Council.pdf	
.4.4.7	1	-	Latest	31 October 2022	5.4.4.7 Statement of Common Ground between (1) National Highways and (2) Kent County Council.pdf	
.4.4.8	1	-	Latest	31 October 2022	5.4.4.8 Statement of Common Ground between (1) National Highways and (2) London Borough of Havering.pdf	
5.4.4.9					N/A	
5.4.4.10	1	-	Latest	31 October 2022	5.4.4.10 Statement of Common Ground between (1) National Highways and (2) Medway Council.pdf	
5.4.4.11	1	-	Latest	31 October 2022	5.4.4.11 Statement of Common Ground between (1) National Highways and (2) Transport for London.pdf	
5.4.4.12	1	-	Latest	31 October 2022	5.4.4.12 Statement of Common Ground between (1) National Highways and (2) Thurrock Council.pdf	
5.4.4.13	1	-	Latest	31 October 2022	5.4.4.13 Statement of Common Ground between (1) National Highways and (2) Tonbridge & Malling Borough Council.pdf	
5.4.5.1	1	-	Latest	31 October 2022	5.4.5.1 Statement of Common Ground between (1) National Highways and (2) Cobham Parish Council.pdf	
5.4.5.2	1	-	Latest	31 October 2022	5.4.5.2 Statement of Common Ground between (1) National Highways and (2) Forestry England.pdf	
5.4.5.3	1	-	Latest	31 October 2022	5.4.5.3 Statement of Common Ground between (1) National Highways and (2) Higham Parish Council.pdf	
5.4.5.4	1	-	Latest	31 October 2022	5.4.5.4 Statement of Common Ground between (1) National Highways and (2) Shorne Parish Council.pdf	
5.4.5.5	1	-	Latest	31 October 2022	5.4.5.5 Statement of Common Ground between (1) National Highways and (2) Thames Chase Trust.pdf	
5.5	1	-	Latest	31 October 2022	5.5 Statement responding to Local Authority stated positions on Adequacy of Consultation.pdf	
/olume 6	Enviror	nmental I	mpact Asse	essment (EIA) Informa	tion	
6.1	1	-	Latest	31 October 2022	6.1 Environmental Statement Chapter 1 - Introduction.pdf	
6.1	1	-	Latest	31 October 2022	6.1 Environmental Statement Chapter 2 - Project Description.pdf	
6.1	1	-	Latest	31 October 2022	6.1 Environmental Statement Chapter 3 - Assessment of Reasonable Alternatives.pdf	
6.1	1	-	Latest	31 October 2022	6.1 Environmental Statement Chapter 4 - EIA Methodology.pdf	

Doc No.	Rev No.	PINS Ref	Version	Submission Date	Document Title
6.1	1	-	Latest	31 October 2022	6.1 Environmental Statement Chapter 5 - Air Quality.pdf
<u>6.1</u>	<u>1</u>		<u>Obsolete</u>	31 October 2022	6.1 Environmental Statement Chapter 6 - Cultural Heritage.pdf
6.1	2	-	Latest	19 December 2022,	6.1 Environmental Statement Chapter 6 - Cultural Heritage_v2.0_tracked changes.pdf
					6.1 Environmental Statement Chapter 6 - Cultural Heritage_v2.0_clean.pdf
6.1	1	-	Latest	31 October 2022	6.1 Environmental Statement Chapter 7 - Landscape and Visual.pdf
6.1	1	-	Latest	31 October 2022	6.1 Environmental Statement Chapter 8 - Terrestrial Biodiversity.pdf
6.1	1	-	Latest	31 October 2022	6.1 Environmental Statement Chapter 9 - Marine Biodiversity.pdf
6.1	1	-	Latest	31 October 2022	6.1 Environmental Statement Chapter 10 - Geology and Soils.pdf
6.1	1	-	Latest	31 October 2022	6.1 Environmental Statement Chapter 11 - Material Assets and Waste.pdf
6.1	1	-	Latest	31 October 2022	6.1 Environmental Statement Chapter 12 - Noise and Vibration.pdf
6.1	1	-	Latest	31 October 2022	6.1 Environmental Statement Chapter 13 - Population and Human Health.pdf
6.1	1	-	Latest	31 October 2022	6.1 Environmental Statement Chapter 14 - Road Drainage and the Water Environment.pdf
6.1	1	-	Latest	31 October 2022	6.1 Environmental Statement Chapter 15 - Climate.pdf
6.1	1	-	Latest	31 October 2022	6.1 Environmental Statement Chapter 16 - Cumulative Effects Assessment.pdf
6.1	1	-	Latest	31 October 2022	6.1 Environmental Statement Chapter 17 - Summary.pdf
6.1	1	-	Latest	31 October 2022	6.1 Glossary and Acronyms for the Environmental Statement.pdf
6.2	1	-	Latest	31 October 2022	6.2 Environmental Statement Figure 2.1 - Route Alignment and Order Limits.pdf
<u>6.2</u>	1		<u>Obsolete</u>	<u>31 October 2022</u>	6.2 Environmental Statement Figure 2.2 - Project Proposals.pdf
6.2	2	-	Latest	19 December 2022	6.2 Environmental Statement Figure 2.2 - Project Proposals_v2.0.pdf
6.2	1	-	Latest	31 October 2022	6.2 Environmental Statement Figure 2.3 - Environmental Constraints Plan.pdf
6.2	1	-	Latest	31 October 2022	6.2 Environmental Statement Figure 2.4 - Environmental Masterplan Sections 1 & 1A (1 of 10).pdf
6.2	1	-	Latest	31 October 2022	6.2 Environmental Statement Figure 2.4 - Environmental Masterplan Section 2 (2 of 10).pdf
6.2	1	-	Latest	31 October 2022	6.2 Environmental Statement Figure 2.4 - Environmental Masterplan Section 3 (3 of 10).pdf
6.2	1	-	Latest	31 October 2022	6.2 Environmental Statement Figure 2.4 - Environmental Masterplan Section 4 (4 of 10).pdf
6.2	1	-	Latest	31 October 2022	6.2 Environmental Statement Figure 2.4 - Environmental Masterplan Section 9 (5 of 10).pdf
6.2	1	-	Latest	31 October 2022	6.2 Environmental Statement Figure 2.4 - Environmental Masterplan Section 10 (6 of 10).pdf
6.2	1	-	Latest	31 October 2022	6.2 Environmental Statement Figure 2.4 - Environmental Masterplan Section 11 (7 of 10).pdf
6.2	1	-	Latest	31 October 2022	6.2 Environmental Statement Figure 2.4 - Environmental Masterplan Section 12 (8 of 10).pdf
6.2	1	-	Latest	31 October 2022	6.2 Environmental Statement Figure 2.4 - Environmental Masterplan Section 13 (9 of 10).pdf
6.2	1	-	Latest	31 October 2022	6.2 Environmental Statement Figure 2.4 - Environmental Masterplan Section 14 (10 of 10).pdf
6.2	1	-	Latest	31 October 2022	6.2 Environmental Statement Figure 2.5 - Construction Information.pdf
6.2	1	-	Latest	31 October 2022	6.2 Environmental Statement Figure 5.1 - Construction Dust Study Area.pdf
6.2	1	-	Latest	31 October 2022	6.2 Environmental Statement Figure 5.2 - Construction Traffic Study Area.pdf
6.2	1	-	Latest	31 October 2022	6.2 Environmental Statement Figure 5.3 - Operational Study Area (1 of 3).pdf

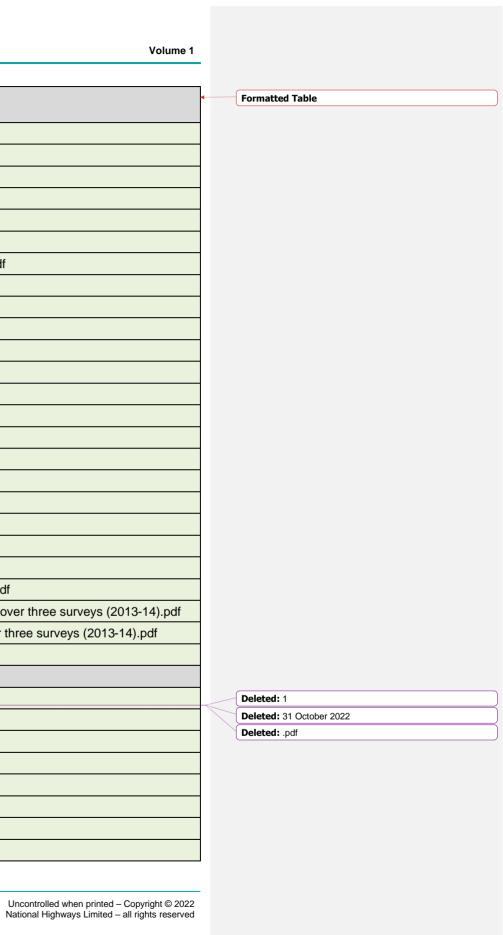


oc No.	Rev No.	PINS Ref	Version	Submission Date	Document Title
2	1	-	Latest	31 October 2022	6.2 Environmental Statement Figure 5.3 - Operational Study Area (2 of 3).pdf
2	1	-	Latest	31 October 2022	6.2 Environmental Statement Figure 5.3 - Operational Study Area (3 of 3).pdf
.2	1	-	Latest	31 October 2022	6.2 Environmental Statement Figure 5.4 - Air Quality Monitoring Sites and 2016 Annual Mean Data (1 of 3).pdf
.2	1	-	Latest	31 October 2022	6.2 Environmental Statement Figure 5.4 - Air Quality Monitoring Sites and 2016 Annual Mean Data (2 of 3).pdf
2	1	-	Latest	31 October 2022	6.2 Environmental Statement Figure 5.4 - Air Quality Monitoring Sites and 2016 Annual Mean Data (3 of 3).pdf
2	1	_	Latest	31 October 2022	6.2 Environmental Statement Figure 5.5 - Construction Traffic Receptors and Results (1 of 2).pdf
2	1		Latest	31 October 2022	6.2 Environmental Statement Figure 5.5 - Construction Traffic Receptors and Results (2 of 2).pdf
2	1	<u> </u>	Latest	31 October 2022	6.2 Environmental Statement Figure 5.6 - Operational Phase Receptors and Results (1 of 4).pdf
2	1	-	Latest	31 October 2022	6.2 Environmental Statement Figure 5.6 - Operational Phase Receptors and Results (2 of 4).pdf
- 2	1	-	Latest	31 October 2022	6.2 Environmental Statement Figure 5.6 - Operational Phase Receptors and Results (3 of 4).pdf
- <u>2</u>	1	_	Latest	31 October 2022	6.2 Environmental Statement Figure 5.6 - Operational Phase Receptors and Results (4 of 4).pdf
	1		Latest	31 October 2022	6.2 Environmental Statement Figure 5.7 - PCM Links in Construction and Operational Study Area.pdf
- 2	1		Latest	31 October 2022	6.2 Environmental Statement Figure 6.1 - Archaeological Baseline and Assets Assessed as Likely to Experience an Effect (1 of 3).pdf
2	1	-	Latest	31 October 2022	6.2 Environmental Statement Figure 6.1 - Archaeological Baseline and Assets Assessed as Likely to Experience an Effect (2 of 3).pdf
<u>-</u> 2	1	-	Latest	31 October 2022	6.2 Environmental Statement Figure 6.1 - Archaeological Baseline and Assets Assessed as Likely to Experience an Effect (2 of 3).pdf
	1	-		31 October 2022	6.2 Environmental Statement Figure 6.2 - Built Heritage Baseline and Assets Assessed as Likely to Experience an Effect.pdf
2 2	1	-	Latest	31 October 2022	6.2 Environmental Statement Figure 6.3 - Historic landscape.pdf
	1	-	Latest		
2 2	1	-	Latest	31 October 2022	6.2 Environmental Statement Figure 6.4 - Geophysical and Aerial Mapping Survey Results.pdf
	1	-	Latest	31 October 2022	6.2 Environmental Statement Figure 6.5 - Location of Representative Heritage Viewpoints.pdf
	1	-	Latest	31 October 2022	6.2 Environmental Statement Figure 6.6 - Representative Heritage Viewpoints (1 of 2).pdf
	1	-	Latest	31 October 2022	6.2 Environmental Statement Figure 6.6 - Representative Heritage Viewpoints (2 of 2).pdf
	1	-	Latest	31 October 2022	6.2 Environmental Statement Figure 6.7 - Archaeological Trial Trench Evaluation Carried Out by LTC.pdf
	1	-	Latest	31 October 2022	6.2 Environmental Statement Figure 6.8 - Archaeology and Geology.pdf
	1	-	Latest	31 October 2022	6.2 Environmental Statement Figure 6.9 - Palaeolithic Archaeology.pdf
	1	-	Latest	31 October 2022	6.2 Environmental Statement Figure 7.1 - National Landscape Character including Seascape.pdf
	1	-	Latest	31 October 2022	6.2 Environmental Statement Figure 7.2 - Local Landscape Character Areas.pdf
	1	-	Latest	31 October 2022	6.2 Environmental Statement Figure 7.3 - Environmental Lighting Zones.pdf
	1	-	Latest	31 October 2022	6.2 Environmental Statement Figure 7.4 - Landscape Designations.pdf
	1	-	Latest	31 October 2022	6.2 Environmental Statement Figure 7.5 - Tranquillity Campaign to Protect Rural England.pdf
2	1	-	Latest	31 October 2022	6.2 Environmental Statement Figure 7.6 - Landscape Tranquillity Baseline Noise Survey Locations.pdf
2	1	-	Latest	31 October 2022	6.2 Environmental Statement Figure 7.7 - Greenbelt and Settlement Boundaries.pdf
2	1	-	Latest	31 October 2022	6.2 Environmental Statement Figure 7.8 - ZTV - 5km DTM Analysis of Main Construction Compounds (1 of 2).pdf
2	1	-	Latest	31 October 2022	6.2 Environmental Statement Figure 7.8 - ZTV - 5km DTM Analysis of Main Construction Compounds (2 of 2).pdf
.2	1	-	Latest	31 October 2022	6.2 Environmental Statement Figure 7.9 - ZTV (5km) - Lower Thames Crossing Electricity Overhead Line (OHL) Diversions Analysis.pdf

ower Tham	es Crossin	g – 1.4 Nav	vigation Docum	ent	Volume 1	
Doc No.	Rev No.	PINS Ref	Version	Submission Date	Document Title	Formatted Table
5.2	1	-	Latest	31 October 2022	6.2 Environmental Statement Figure 7.10 - ZTV (5km) - Lower Thames Crossing route Analysis Overview.pdf	
6.2	1	-	Latest	31 October 2022	6.2 Environmental Statement Figure 7.11 - ZTV (5km) - Lower Thames Crossing route Highway Section Analysis (1 of 6).pdf	
6.2	1	-	Latest	31 October 2022	6.2 Environmental Statement Figure 7.11 - ZTV (5km) - Lower Thames Crossing route Highway Section Analysis (2 of 6).pdf	
6.2	1	-	Latest	31 October 2022	6.2 Environmental Statement Figure 7.11 - ZTV (5km) - Lower Thames Crossing route Highway Section Analysis (3 of 6).pdf	
6.2	1	-	Latest	31 October 2022	6.2 Environmental Statement Figure 7.11 - ZTV (5km) - Lower Thames Crossing route Highway Section Analysis (4 of 6).pdf	
6.2	1	-	Latest	31 October 2022	6.2 Environmental Statement Figure 7.11 - ZTV (5km) - Lower Thames Crossing route Highway Section Analysis (5 of 6).pdf	
6.2	1	-	Latest	31 October 2022	6.2 Environmental Statement Figure 7.11 - ZTV (5km) - Lower Thames Crossing route Highway Section Analysis (6 of 6).pdf	
6.2	1	-	Latest	31 October 2022	6.2 Environmental Statement Figure 7.12 - ZTV (2.5km) - Lower Thames Crossing route Analysis Overview (1 of 2).pdf	
6.2	1	-	Latest	31 October 2022	6.2 Environmental Statement Figure 7.12 - ZTV (2.5km) - Lower Thames Crossing route Analysis Overview (2 of 2).pdf	
6.2	1	-	Latest	31 October 2022	6.2 Environmental Statement Figure 7.13 - ZTV (2.5km) - Lower Thames Crossing route Highway Section Analysis (1 of 4).pdf	
6.2	1	-	Latest	31 October 2022	6.2 Environmental Statement Figure 7.13 - ZTV (2.5km) - Lower Thames Crossing route Highway Section Analysis (2 of 4).pdf	
6.2	1	-	Latest	31 October 2022	6.2 Environmental Statement Figure 7.13 - ZTV (2.5km) - Lower Thames Crossing route Highway Section Analysis (3 of 4).pdf	
6.2	1	-	Latest	31 October 2022	6.2 Environmental Statement Figure 7.13 - ZTV (2.5km) - Lower Thames Crossing route Highway Section Analysis (4 of 4).pdf	
6.2	1	-	Latest	31 October 2022	6.2 Environmental Statement Figure 7.14 - ZTV (2.5km) - Lower Thames Crossing route Analysis with Earthwork Mitigation Overview (1 of 2).pdf	
6.2	1	-	Latest	31 October 2022	6.2 Environmental Statement Figure 7.14 - ZTV (2.5km) - Lower Thames Crossing route Analysis with Earthwork Mitigation Overview (2 of 2).pdf	
.2	1	-	Latest	31 October 2022	6.2 Environmental Statement Figure 7.15 - ZTV (2.5km) - Lower Thames Crossing route Highway Section with Earthwork Mitigation (1 of 12).pdf	
6.2	1	-	Latest	31 October 2022	6.2 Environmental Statement Figure 7.15 - ZTV (2.5km) - Lower Thames Crossing route Highway Section with Earthwork Mitigation (2 of 12).pdf	
5.2	1	-	Latest	31 October 2022	6.2 Environmental Statement Figure 7.15 - ZTV (2.5km) - Lower Thames Crossing route Highway Section with Earthwork Mitigation (3 of 12).pdf	
.2	1	-	Latest	31 October 2022	6.2 Environmental Statement Figure 7.15 - ZTV (2.5km) - Lower Thames Crossing route Highway Section with Earthwork Mitigation (4 of 12).pdf	
6.2	1	-	Latest	31 October 2022	6.2 Environmental Statement Figure 7.15 - ZTV (2.5km) - Lower Thames Crossing route Highway Section with Earthwork Mitigation (5 of 12).pdf	
6.2	1	-	Latest	31 October 2022	6.2 Environmental Statement Figure 7.15 - ZTV (2.5km) - Lower Thames Crossing route Highway Section with Earthwork Mitigation (6 of 12).pdf	
6.2	1	-	Latest	31 October 2022	6.2 Environmental Statement Figure 7.15 - ZTV (2.5km) - Lower Thames Crossing route Highway Section with Earthwork Mitigation (7 of 12).pdf	
6.2	1	-	Latest	31 October 2022	6.2 Environmental Statement Figure 7.15 - ZTV (2.5km) - Lower Thames Crossing route Highway Section with Earthwork Mitigation (8 of 12).pdf	
6.2	1	-	Latest	31 October 2022	6.2 Environmental Statement Figure 7.15 - ZTV (2.5km) - Lower Thames Crossing route Highway Section with Earthwork Mitigation (9 of 12).pdf	
6.2	1	-	Latest	31 October 2022	6.2 Environmental Statement Figure 7.15 - ZTV (2.5km) - Lower Thames Crossing route Highway Section with Earthwork Mitigation (10 of 12).pdf	
.2	1	-	Latest	31 October 2022	6.2 Environmental Statement Figure 7.15 - ZTV (2.5km) - Lower Thames Crossing route Highway Section with Earthwork Mitigation (11 of 12).pdf	
.2	1	-	Latest	31 October 2022	6.2 Environmental Statement Figure 7.15 - ZTV (2.5km) - Lower Thames Crossing route Highway Section with Earthwork Mitigation (12 of 12).pdf	
.2	1	-	Latest	31 October 2022	6.2 Environmental Statement Figure 7.16 - Visual Effects Drawing with Representative Viewpoint and Photomontage Locations.pdf	
5.2	1	-	Latest	31 October 2022	6.2 Environmental Statement Figure 7.17 - Representative Viewpoints - Winter and Summer Views (1 of 8).pdf	
6.2	1	-	Latest	31 October 2022	6.2 Environmental Statement Figure 7.17 - Representative Viewpoints - Winter and Summer Views (2 of 8).pdf	
6.2	1	-	Latest	31 October 2022	6.2 Environmental Statement Figure 7.17 - Representative Viewpoints - Winter and Summer Views (3 of 8).pdf	
6.2	1	-	Latest	31 October 2022	6.2 Environmental Statement Figure 7.17 - Representative Viewpoints - Winter and Summer Views (4 of 8).pdf	
6.2	1	-	Latest	31 October 2022	6.2 Environmental Statement Figure 7.17 - Representative Viewpoints - Winter and Summer Views (5 of 8).pdf	
6.2	1	-	Latest	31 October 2022	6.2 Environmental Statement Figure 7.17 - Representative Viewpoints - Winter and Summer Views (6 of 8).pdf	

oc No.	Rev No.	PINS Ref	Version	Submission Date	Document Title	
	1	-	Latest	31 October 2022	6.2 Environmental Statement Figure 7.17 - Representative Viewpoints - Winter and Summer Views (7 of 8).pdf	
	1	-	Latest	31 October 2022	6.2 Environmental Statement Figure 7.17 - Representative Viewpoints - Winter and Summer Views (8 of 8).pdf	
	1	-	Latest	31 October 2022	6.2 Environmental Statement Figure 7.18 - Representative Viewpoints - Night-time (inc. Winter) Views.pdf	
	1	-	Latest	31 October 2022	6.2 Environmental Statement Figure 7.19 - Photomontages - Winter Year 1 and Summer Year 15 (1 of 4).pdf	
_	1	-	Latest	31 October 2022	6.2 Environmental Statement Figure 7.19 - Photomontages - Winter Year 1 and Summer Year 15 (2 of 4).pdf	
	1	-	Latest	31 October 2022	6.2 Environmental Statement Figure 7.19 - Photomontages - Winter Year 1 and Summer Year 15 (3 of 4).pdf	
	1	-	Latest	31 October 2022	6.2 Environmental Statement Figure 7.19 - Photomontages - Winter Year 1 and Summer Year 15 (4 of 4).pdf	
	1		Latest	31 October 2022	6.2 Environmental Statement Figure 7.20.1 - Traffic effects on Kent Downs AONB during construction (1 of 6).pdf	
	1	-	Latest	31 October 2022	6.2 Environmental Statement Figure 7.20.1 - Traffic effects on Kent Downs AONB during construction (2 of 6).pdf	
	1		Latest	31 October 2022	6.2 Environmental Statement Figure 7.20.1 - Traffic effects on Kent Downs AONB during construction (2 of 6).pdf	
	1		Latest	31 October 2022	6.2 Environmental Statement Figure 7.20.1 - Traffic effects on Kent Downs AONB during construction (4 of 6).pdf	
	1		Latest	31 October 2022	6.2 Environmental Statement Figure 7.20.1 - Traffic effects on Kent Downs AONB during construction (4 of 0).pdf	
	1	-	Latest	31 October 2022	6.2 Environmental Statement Figure 7.20.1 - Traffic effects on Kent Downs AONB during construction (6 of 6).pdf	
	1	-	Latest	31 October 2022	6.2 Environmental Statement Figure 7.20.2 - Traffic effects on Kent Downs AONB during construction (6 of 6).pdf	
	1	-	Latest	31 October 2022	6.2 Environmental Statement Figure 7.21.1 - Noise effects on Kent Downs AONB during operational year 2030 and 2043.pdf	
	1	-	-	31 October 2022		
2	1	-	Latest		6.2 Environmental Statement Figure 7.21.2 - Noise effects on Kent Downs AONB during operational year 2030 and 2045.pdf	
2	1	-	Latest	31 October 2022	6.2 Environmental Statement Figure 7.21.3 - Existing Tranquillity within Kent Downs AONB.pdf	
	1	-	Latest	31 October 2022	6.2 Environmental Statement Figure 7.22 - Tree Survey Dual Scope Layout.pdf	
	1	-	Latest	31 October 2022	6.2 Environmental Statement Figure 7.23 - Existing Tree Constraints Plan (1 of 2).pdf	
	1	-	Latest	31 October 2022	6.2 Environmental Statement Figure 7.23 - Existing Tree Constraints Plan (2 of 2).pdf	
	1	-	Latest	31 October 2022	6.2 Environmental Statement Figure 7.24 - Tree Removal and Retention Plan.pdf	
2	1	-	Latest	31 October 2022	6.2 Environmental Statement Figure 8.1 - Designated Sites.pdf	
	1	-	Latest	31 October 2022	6.2 Environmental Statement Figure 8.2 - Phase 1 Habitat Map.pdf	
	1	-	Latest	31 October 2022	6.2 Environmental Statement Figure 8.3 - Hedgerow Regulations Assessment.pdf	
	1	-	Latest	31 October 2022	6.2 Environmental Statement Figure 8.4 - NVC and Lower Plant Survey Locations.pdf	
	1	-	Latest	31 October 2022	6.2 Environmental Statement Figure 8.5 - Invasive Plant Species Locations.pdf	
	1	-	Latest	31 October 2022	6.2 Environmental Statement Figure 8.6 - Phase 1 field and desk based assessment coverage.pdf	
	1	-	Latest	31 October 2022	6.2 Environmental Statement Figure 8.7 - Invertebrate Survey Locations.pdf	
2	1	-	Latest	31 October 2022	6.2 Environmental Statement Figure 8.8 - GCN Presence_Absence Results.pdf	
	1	-	Latest	31 October 2022	6.2 Environmental Statement Figure 8.9 - Reptile Survey Results.pdf	
	1	-	Latest	31 October 2022	6.2 Environmental Statement Figure 8.10 - Ornithology Survey Areas.pdf	
	1	-	Latest	31 October 2022	6.2 Environmental Statement Figure 8.11 - Ornithology Intertidal Vantage Point Results.pdf	
	1	-	Latest	31 October 2022	6.2 Environmental Statement Figure 8.12 - Ornithology Intertidal vantage point results - assemblages.pdf	
2	1	-	Latest	31 October 2022	6.2 Environmental Statement Figure 8.13 - Functionally Linked Land Transects - Wintering.pdf	

Doc No.	Rev No.	PINS Ref	Version	Submission Date	Document Title
6.2	1	-	Latest	31 October 2022	6.2 Environmental Statement Figure 8.14 - Functionally linked land transect results - wintering (nocturnal).pdf
6.2	1	-	Latest	31 October 2022	6.2 Environmental Statement Figure 8.15 - Functionally Linked Land Transects - Breeding.pdf
6.2	1	-	Latest	31 October 2022	6.2 Environmental Statement Figure 8.16 - Designated Woodland Transect Results - Wintering.pdf
6.2	1	-	Latest	31 October 2022	6.2 Environmental Statement Figure 8.17 - Designated Woodland Transect Results - Breeding.pdf
6.2	1	-	Latest	31 October 2022	6.2 Environmental Statement Figure 8.18 - Ornithology Main Route Transects Results - Wintering.pdf
6.2	1	-	Latest	31 October 2022	6.2 Environmental Statement Figure 8.19 - Ornithology Main Route Transects Results - Breeding.pdf
6.2	1	-	Latest	31 October 2022	6.2 Environmental Statement Figure 8.20 - Ornithology Barn Owl Distribution and Breeding Sites (CONFIDENTIAL).pdf
6.2	1	-	Latest	31 October 2022	6.2 Environmental Statement Figure 8.21 - Ornithology Marsh Harrier Distribution (CONFIDENTIAL).pdf
6.2	1	-	Latest	31 October 2022	6.2 Environmental Statement Figure 8.22 - Ornithology Other Schedule 1 Species Distribution.pdf
6.2	1	-	Latest	31 October 2022	6.2 Environmental Statement Figure 8.23 - Woodland Assessment Locations and Bat Tree Survey Results.pdf
6.2	<u>1</u>	-	Latest	31 October 2022	6.2 Environmental Statement Figure 8.24 - Bat Building Survey Results.pdf
6.2	<u>1</u>	-	Latest	31 October 2022	6.2 Environmental Statement Figure 8.25 - Bat Transect and Crossing Point Locations.pdf
6.2	<u>1</u>	-	Latest	31 October 2022	6.2 Environmental Statement Figure 8.26 - Dormouse Survey Locations and Results.pdf
6.2	1	-	Latest	31 October 2022	6.2 Environmental Statement Figure 8.27 - Otter and Water Vole Survey Results.pdf
6.2	1	-	Latest	31 October 2022	6.2 Environmental Statement Figure 8.28 - Tilbury 2 Water Vole Survey Results.pdf
6.2	1	-	Latest	31 October 2022	6.2 Environmental Statement Figure 8.29 - Badger Survey Results (CONFIDENTIAL).pdf
6.2	1	-	Latest	31 October 2022	6.2 Environmental Statement Figure 8.30 - Badger Bait Marking Survey Results (CONFIDENTIAL).pdf
6.2	1	-	Latest	31 October 2022	6.2 Environmental Statement Figure 8.31 - Other Mammals Survey Results.pdf
6.2	1	-	Latest	31 October 2022	6.2 Environmental Statement Figure 8.32 - Compensation area Phase 1 survey.pdf
6.2	1	-	Latest	31 October 2022	6.2 Environmental Statement Figure 8.33 - Ancient Woodland Impacts.pdf
6.2	1	-	Latest	31 October 2022	6.2 Environmental Statement Figure 8.34 - Badger Results (CONFIDENTIAL).pdf
6.2	1	-	Latest	31 October 2022	6.2 Environmental Statement Figure 9.1 - Nationally and internationally designated sites within 11km of Order Limits.pdf
6.2	1	-	Latest	31 October 2022	6.2 Environmental Statement Figure 9.2 - Comparison of common seal locations in the vicinity of the Thames Estuary over three surveys (20
6.2	1	-	Latest	31 October 2022	6.2 Environmental Statement Figure 9.3 - Comparison of grey seal locations in the vicinity of the Thames Estuary over three surveys (2013-1
6.2	1	-	Latest	31 October 2022	6.2 Environmental Statement Figure 10.1 - Geology Site Walkover.pdf
<u>6.2</u>	<u>1</u>	=	<u>Obsolete</u>	31 October 2022	6.2 Environmental Statement Figure 10.2 - Soil Scape Mapping.pdf
6.2	2	-	Latest	,19 December 2022	6.2 Environmental Statement Figure 10.2 - Soil Scape Mapping_v2.0.pdf
6.2	1	-	Latest	31 October 2022	6.2 Environmental Statement Figure 10.3 - Provisional Agricultural Land Classification Mapping.pdf
6.2	1	-	Latest	31 October 2022	6.2 Environmental Statement Figure 10.4 - Agricultural Land Classification Mapping.pdf
6.2	1	-	Latest	31 October 2022	6.2 Environmental Statement Figure 10.5 - Refined Conceptual Site Model - Credible Contamination Sources.pdf
6.2	1	-	Latest	31 October 2022	6.2 Environmental Statement Figure 10.6 - Superficial Deposits.pdf
6.2	1	-	Latest	31 October 2022	6.2 Environmental Statement Figure 10.7 - Bedrock Geology.pdf
6.2	1	-	Latest	31 October 2022	6.2 Environmental Statement Figure 10.8 - Local Geological Sites.pdf
6.2	1	-	Latest	31 October 2022	6.2 Environmental Statement Figure 10.9 - Unexploded Ordnance Map.pdf



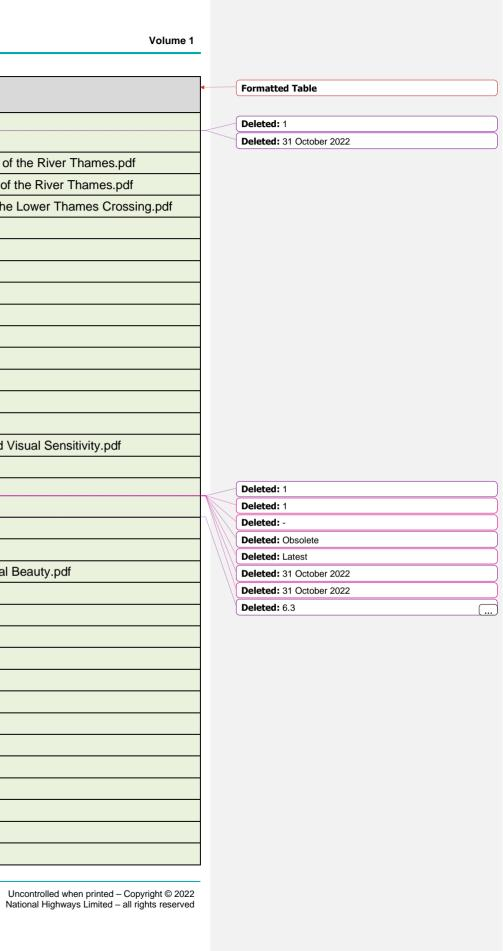
Doc No.	Rev No.	PINS Ref	Version	Submission Date	Document Title
6.2	1	-	Latest	31 October 2022	6.2 Environmental Statement Figure 11.1 - Active Landfill and Waste Transfer and Treatment.pdf
6.2	1	-	Latest	31 October 2022	6.2 Environmental Statement Figure 12.1 - Construction Noise and Vibration Study Area.pdf
6.2	1	-	Latest	31 October 2022	6.2 Environmental Statement Figure 12.2 - Construction Traffic Noise - Affected Links.pdf
6.2	1	-	Latest	31 October 2022	6.2 Environmental Statement Figure 12.3 - Operational Road Traffic Noise Study Area.pdf
6.2	1	-	Latest	31 October 2022	6.2 Environmental Statement Figure 12.4 - Operational Ventilation Noise Sensitive Receptors.pdf
6.2	1	-	Latest	31 October 2022	6.2 Environmental Statement Figure 12.5 - Baseline Noise Monitoring Locations.pdf
6.2	<u>1</u>	-	Latest	31 October 2022	6.2 Environmental Statement Figure 12.6 - Operational Road Traffic Noise Mitigation.pdf
6.2	1	-	Latest	31 October 2022	6.2 Environmental Statement Figure 12.7 - Opening Year Noise Change Contour (DSOY minus DMOY).pdf
6.2	1	-	Latest	31 October 2022	6.2 Environmental Statement Figure 12.8 - Future Year Noise Change Contour (DSFY minus DMOY).pdf
6.2	1	-	Latest	31 October 2022	6.2 Environmental Statement Figure 13.1 - Population and Human Health Baseline – Private Property & Housing, Development Land & Busin Community Land & Asset.pdf
6.2	1	-	Latest	31 October 2022	6.2 Environmental Statement Figure 13.2 - Population and Human Health Baseline – PRoW and WCH routes.pdf
6.2	1	-	Latest	31 October 2022	6.2 Environmental Statement Figure 13.3 - Population and Human Health Assessment - Properties and Businesses at Risk of Demolition.pdf
6.2	1	-	Latest	31 October 2022	6.2 Environmental Statement Figure 13.4 - Population and Human Health Assessment - Proposed WCH Links.pdf
6.2	1	-	Latest	31 October 2022	6.2 Environmental Statement Figure 13.5 - Agricultural Landowners.pdf
6.2	1	-	Latest	31 October 2022	6.2 Environmental Statement Figure 14.1 - Surface Water Receptors and Resources.pdf
6.2	1	-	Latest	31 October 2022	6.2 Environmental Statement Figure 14.2 - Groundwater Receptors and Resources.pdf
6.2	1	-	Latest	31 October 2022	6.2 Environmental Statement Figure 14.3 - Superficial Aquifer Designations.pdf
<u>6.2</u>	<u>1</u>	E .	<u>Obsolete</u>	31 October 2022	6.2 Environmental Statement Figure 14.4 - Bedrock Aquifer Designations.pdf
6.2	2	-	Latest	<u>19 December 2022</u>	6.2 Environmental Statement Figure 14.4 - Bedrock Aquifer Designations v2.0.pdf,
6.2	1	-	Latest	31 October 2022	6.2 Environmental Statement Figure 14.5 - Water Framework Directive - Surface Water Bodies, Transitional Waterbodies and Current Status
6.2	1	-	Latest	31 October 2022	6.2 Environmental Statement Figure 14.6 - Water Framework Directive – Groundwater Bodies and Current Status.pdf
6.2	1	-	Latest	31 October 2022	6.2 Environmental Statement Figure 14.7 - Water Framework Directive – Protected Areas.pdf
6.2	1	-	Latest	31 October 2022	6.2 Environmental Statement Figure 16.1 - Cumulative Zones of Influence.pdf
6.2	1	-	Latest	31 October 2022	6.2 Environmental Statement Figure 16.2 - Developments in the Cumulative Shortlist.pdf
6.2	1	-	Latest	31 October 2022	6.2 Environmental Statement Figure 16.3 - Overview Map of Local Authorities and Wards.pdf
6.3	1	-	Latest	31 October 2022	6.3 Environmental Statement Appendix 1.1 - Competent Expert Evidence.pdf
6.3	1	-	Latest	31 October 2022	6.3 Environmental Statement Appendix 1.2 - Summary of Section 42 comments and National Highways responses.pdf
6.3	1	-	Latest	31 October 2022	6.3 Environmental Statement Appendix 1.3 - Assessment of proposed gas pipeline works for the purposes of section 20 of the Planning Act
<u>6.3</u>	<u>1</u>		<u>Obsolete</u>	31 October 2022	6.3 Environmental Statement Appendix 2.1 - Construction Supporting Information.pdf
6.3	2	-	Latest	<u>19 December 2022</u>	6.3 Environmental Statement Appendix 2.1 - Construction Supporting Information_v2.0_tracked changes.pdf
					6.3 Environmental Statement Appendix 2.1 - Construction Supporting Information_v2.0_clean.pdf
6.3	1	-	Latest	31 October 2022	6.3 Environmental Statement Appendix 2.2 - Code of Construction Practice, First iteration of Environmental Management Plan.pdf
6.3	1	-	Latest	31 October 2022	6.3 Environmental Statement Appendix 2.2 - Code of Construction Practice, First iteration of Environmental Management Plan - Annex A - O Waste Management Plan.pdf



Doc No.	Rev No.	PINS Ref	Version	Submission Date	Document Title
6.3	1	-	Latest	31 October 2022	6.3 Environmental Statement Appendix 2.2 - Code of Construction Practice, First iteration of Environmental Management Plan - Annex B - O Materials Handling Plan.pdf
6.3	1	-	Latest	31 October 2022	6.3 Environmental Statement Appendix 2.2 - Code of Construction Practice, First iteration of Environmental Management Plan - Annex C - Pr Works Environmental Management Plan.pdf
6.3	1	-	Latest	31 October 2022	6.3 Environmental Statement Appendix 4.1 - The Inspectorate's Scoping Opinion and National Highways Response.pdf
6.3	1	-	Latest	31 October 2022	6.3 Environmental Statement Appendix 4.2 - Major Accidents and Disasters Long List.pdf
6.3	1	-	Latest	31 October 2022	6.3 Environmental Statement Appendix 4.3 - Major Accidents and Disasters Short List.pdf
6.3	1	-	Latest	31 October 2022	6.3 Environmental Statement Appendix 4.4 - Traffic and Transport.pdf
6.3	1	-	Latest	31 October 2022	6.3 Environmental Statement Appendix 4.5 - EIA Methodology Policy.pdf
6.3	1	-	Latest	31 October 2022	6.3 Environmental Statement Appendix 5.1 - Air Quality Methodology.pdf
6.3	1	-	Latest	31 October 2022	6.3 Environmental Statement Appendix 5.2 - Air Quality Baseline Conditions.pdf
6.3	1	-	Latest	31 October 2022	6.3 Environmental Statement Appendix 5.3 - Air Quality Construction Phase Results.pdf
6.3	1	-	Latest	31 October 2022	6.3 Environmental Statement Appendix 5.4 - Air Quality Operational Phase Results.pdf
6.3	1	-	Latest	31 October 2022	6.3 Environmental Statement Appendix 5.5 - Air Quality Legislation and Policy.pdf
6.3	1	-	Latest	31 October 2022	6.3 Environmental Statement Appendix 5.6 - Project Air Quality Action Plan.pdf
6.3	1	-	Latest	31 October 2022	6.3 Environmental Statement Appendix 6.1 - Cultural Heritage Desk-based Assessment (1 of 4).pdf
6.3	1	-	Latest	31 October 2022	6.3 Environmental Statement Appendix 6.1 - Cultural Heritage Desk-based Assessment (2 of 4).pdf
6.3	1	-	Latest	31 October 2022	6.3 Environmental Statement Appendix 6.1 - Cultural Heritage Desk-based Assessment (3 of 4).pdf
6.3	1	-	Latest	31 October 2022	6.3 Environmental Statement Appendix 6.1 - Cultural Heritage Desk-based Assessment (4 of 4).pdf
6.3	1	-	Latest	31 October 2022	6.3 Environmental Statement Appendix 6.2 - Aerial Investigation and Mapping Report.pdf
6.3	1	-	Latest	31 October 2022	6.3 Environmental Statement Appendix 6.3 - Archaeological Desk-Based Assessment of 20th century Military Archaeology.pdf
6.3	1	-	Latest	31 October 2022	6.3 Environmental Statement Appendix 6.4 - Coastal Fortifications Statements of Significance.pdf
6.3	1	-	Latest	31 October 2022	6.3 Environmental Statement Appendix 6.5 - Lower Thames Crossing - Palaeolithic and Quaternary Deposit Model (PQDM) and Desk-based Assessment of Palaeolithic Potential.pdf
6.3	1	-	Latest	31 October 2022	6.3 Environmental Statement Appendix 6.6 - Lower Thames Crossing - Standalone Palaeolithic Archaeological Assessment and Research Fi (SPAA-&-RF).pdf
<u>6.3</u>	<u>1</u>		<u>Obsolete</u>	31 October 2022	6.3 Environmental Statement Appendix 6.7 - Geophysical survey reports (1 of 2).pdf
6.3	2	-	Latest	19 December 2022	6.3 Environmental Statement Appendix 6.7 - Geophysical survey reports (1 of 2)_v2.0.pdf
6.3	1	-	Latest	31 October 2022	6.3 Environmental Statement Appendix 6.7 - Geophysical survey reports (2 of 2).pdf
6.3	1	-	Latest	31 October 2022	6.3 Environmental Statement Appendix 6.8 - Trial Trenching Reports Volume A (1 of 5).pdf
6.3	1	-	Latest	31 October 2022	6.3 Environmental Statement Appendix 6.8 - Trial Trenching Reports Volume B (2 of 5).pdf
6.3	1	-	Latest	31 October 2022	6.3 Environmental Statement Appendix 6.8 - Trial Trenching Reports Volume C (3 of 5).pdf
6.3	1	-	Latest	31 October 2022	6.3 Environmental Statement Appendix 6.8 - Trial Trenching Reports Volume D (4 of 5).pdf
6.3	1	-	Latest	31 October 2022	6.3 Environmental Statement Appendix 6.8 - Trial Trenching Reports Volume E (5 of 5).pdf
6.3	1	-	Latest	31 October 2022	6.3 Environmental Statement Appendix 6.9 - Draft Archaeological Mitigation Strategy and Outline Written Scheme of Investigation.pdf
<u>6.3</u>	1	-	<u>Obsolete</u>	31 October 2022	6.3 Environmental Statement Appendix 6.10 - Assessment Tables.pdf



Doc No.	Rev No.	PINS Ref	Version	Submission Date	Document Title
6.3	2	-	Latest	19 December 2022	6.3 Environmental Statement Appendix 6.10 - Assessment Tables_v2.0_tracked changes.pdf
					6.3 Environmental Statement Appendix 6.10 - Assessment Tables_v2.0_clean.pdf
6.3	1	-	Latest	31 October 2022	6.3 Environmental Statement Appendix 6.11 - Scheme-wide Written Scheme of Investigation for Trial Trenching south of the River Thames.p
6.3	1	-	Latest	31 October 2022	6.3 Environmental Statement Appendix 6.12 - Scheme-wide Written Scheme of Investigation for Trial Trenching north of the River Thames.p
6.3	1	-	Latest	31 October 2022	6.3 Environmental Statement Appendix 6.13 - Holocene Geoarchaeological Desk-based Assessment of the Route of the Lower Thames Cross
6.3	1	-	Latest	31 October 2022	6.3 Environmental Statement Appendix 6.14 - Timeline.pdf
6.3	1	-	Latest	31 October 2022	6.3 Environmental Statement Appendix 6.15 - Master Gazetteer of Heritage Assets.pdf
6.3	1	-	Latest	31 October 2022	6.3 Environmental Statement Appendix 6.16 - Historic Buildings Recording.pdf
6.3	1	-	Latest	31 October 2022	6.3 Environmental Statement Appendix 6.17 - Cultural Heritage Legislation and Policy.pdf
6.3	1	-	Latest	31 October 2022	6.3 Environmental Statement Appendix 7.1 - Local Planning Policy of Relevance to Landscape and Visual.pdf
6.3	1	-	Latest	31 October 2022	6.3 Environmental Statement Appendix 7.2 - Landscape and Visual Assessment Methodology.pdf
6.3	1	-	Latest	31 October 2022	6.3 Environmental Statement Appendix 7.3 - Area of Search and Zone of Theoretical Visibility Analysis.pdf
6.3	1	-	Latest	31 October 2022	6.3 Environmental Statement Appendix 7.4 - National Character Baseline including Seascape Character.pdf
6.3	1	-	Latest	31 October 2022	6.3 Environmental Statement Appendix 7.5 - Local Landscape Character Baseline.pdf
6.3	1	-	Latest	31 October 2022	6.3 Environmental Statement Appendix 7.6 - Kent Downs Area of Outstanding Natural Beauty Relevant Guidance.pdf
6.3	1	-	Latest	31 October 2022	6.3 Environmental Statement Appendix 7.7 - Representative Viewpoint and Visual Receptor Baseline Descriptions and Visual Sensitivity.pdf
<u>6.3</u>	<u>1</u>		<u>Obsolete</u>	31 October 2022	6.3 Environmental Statement Appendix 7.8 - Technical Methodologies.pdf
6.3	2	3	Latest	19 December 2022	6.3 Environmental Statement Appendix 7.8 - Technical Methodologies_v2.0_tracked changes.pdf
					6.3 Environmental Statement Appendix 7.8 - Technical Methodologies_v2.0_clean.pdf
6.3	1	-	Latest	31 October 2022	6.3 Environmental Statement Appendix 7.9 - Schedule of Landscape Effects.pdf
6.3	1	-	Latest	31 October 2022	6.3 Environmental Statement Appendix 7.10 - Schedule of Visual Effects.pdf
6.3	1	-	Latest	31 October 2022	6.3 Environmental Statement Appendix 7.11 - Traffic and Noise Effects on the Kent Downs Area of Outstanding Natural Beauty.pdf
6.3	1	-	Latest	31 October 2022	6.3 Environmental Statement Appendix 7.12 - Arboricultural Impact Assessment.pdf
6.3	1	-	Latest	31 October 2022	6.3 Environmental Statement Appendix 7.13 - Views from the Road Assessment.pdf
6.3	1	-	Latest	31 October 2022	6.3 Environmental Statement Appendix 7.14 - Landscape and Visual Legislation and Policy.pdf
6.3	1	-	Latest	31 October 2022	6.3 Environmental Statement Appendix 8.1 - Designated Sites.pdf
6.3	1	-	Latest	31 October 2022	6.3 Environmental Statement Appendix 8.2 - Plants and Habitats.pdf
6.3	1	-	Latest	31 October 2022	6.3 Environmental Statement Appendix 8.3 - Terrestrial Invertebrates.pdf
6.3	1	-	Latest	31 October 2022	6.3 Environmental Statement Appendix 8.4 - Freshwater Ecology.pdf
6.3	1	-	Latest	31 October 2022	6.3 Environmental Statement Appendix 8.5 - Amphibians.pdf
6.3	1	-	Latest	31 October 2022	6.3 Environmental Statement Appendix 8.6 - Reptiles.pdf
6.3	1	-	Latest	31 October 2022	6.3 Environmental Statement Appendix 8.7 - Ornithology.pdf
6.3	1	-	Latest	31 October 2022	6.3 Environmental Statement Appendix 8.8 - Bats.pdf
6.3	1	-	Latest	31 October 2022	6.3 Environmental Statement Appendix 8.9 - Dormouse.pdf
6.3	1	-	Latest	31 October 2022	6.3 Environmental Statement Appendix 8.10 - Water Vole.pdf



oc No.	Rev No.	PINS Ref	Version	Submission Date	Document Title
3	1	-	Latest	31 October 2022	6.3 Environmental Statement Appendix 8.11 - Otter.pdf
	1	-	Latest	31 October 2022	6.3 Environmental Statement Appendix 8.12 - Badger (CONFIDENTIAL).pdf
	1	-	Latest	31 October 2022	6.3 Environmental Statement Appendix 8.13 - Other Mammals.pdf
3	1	-	Latest	31 October 2022	6.3 Environmental Statement Appendix 8.14 - Designated Sites Air Quality Assessment (1 of 4).pdf
	1	-	Latest	31 October 2022	6.3 Environmental Statement Appendix 8.14 - Designated Sites Air Quality Assessment (2 of 4).pdf
	1	-	Latest	31 October 2022	6.3 Environmental Statement Appendix 8.14 - Designated Sites Air Quality Assessment (3 of 4).pdf
3	1	-	Latest	31 October 2022	6.3 Environmental Statement Appendix 8.14 - Designated Sites Air Quality Assessment (4 of 4).pdf
;	1	-	Latest	31 October 2022	6.3 Environmental Statement Appendix 8.15 - Construction and Operational Light Spill Calculations.pdf
	1	-	Latest	31 October 2022	6.3 Environmental Statement Appendix 8.16 - Draft EPS mitigation licence application - bats.pdf
	1	-	Latest	31 October 2022	6.3 Environmental Statement Appendix 8.17 - Draft EPS mitigation licence application - great crested newts (1 of 5).pdf
	1	-	Latest	31 October 2022	6.3 Environmental Statement Appendix 8.17 - Draft EPS mitigation licence application - great crested newts (2 of 5).pdf
	1	-	Latest	31 October 2022	6.3 Environmental Statement Appendix 8.17 - Draft EPS mitigation licence application - great crested newts (3 of 5).pdf
3	1	_	Latest	31 October 2022	6.3 Environmental Statement Appendix 8.17 - Draft EPS mitigation licence application - great crested newts (4 of 5).pdf
}	1	_	Latest	31 October 2022	6.3 Environmental Statement Appendix 8.17 - Draft EPS mitigation licence application - great crested newts (5 of 5).pdf
	1	_	Latest	31 October 2022	6.3 Environmental Statement Appendix 8.18 - Draft EPS mitigation licence application - dormouse.pdf
	1	_	Latest	31 October 2022	6.3 Environmental Statement Appendix 8.19 - Draft badger development licence application (CONFIDENTIAL).pdf
}	1	_	Latest	31 October 2022	6.3 Environmental Statement Appendix 8.20 - Draft water vole conservation licence application.pdf
3	1	_	Latest	31 October 2022	6.3 Environmental Statement Appendix 8.21 - Biodiversity Metric Calculations.pdf
3	1	_	Latest	31 October 2022	6.3 Environmental Statement Appendix 8.22 - Terrestrial Ecology Surveys at Nitrogen Deposition Compensation Sites.pdf
3	1	_	Latest	31 October 2022	6.3 Environmental Statement Appendix 8.23 - Terrestrial Biodiversity Legislation and Policy.pdf
	1	-	Latest	31 October 2022	 6.3 Environmental Statement Appendix 9.1 - Assessment of ground-borne noise and vibration, and underwater noise from the tunnel boring machine at marine receptors.pdf
6.3	1	_	Latest	31 October 2022	6.3 Environmental Statement Appendix 9.2 - Marine Biodiversity Legislation and Policy.pdf
3	1	-	Latest	31 October 2022	6.3 Environmental Statement Appendix 10.1 - Geology and Soils Legislation and Policy.pdf
3	1	-	Latest	31 October 2022	6.3 Environmental Statement Appendix 10.2 - Stability Report.pdf
;	1	-	Latest	31 October 2022	6.3 Environmental Statement Appendix 10.3 - Site Walkover Factual Report.pdf
	1	-	Latest	31 October 2022	6.3 Environmental Statement Appendix 10.4 - Agricultural Land Classification Factual Report.pdf
	1	-	Latest	31 October 2022	6.3 Environmental Statement Appendix 10.5 - Ground Model.pdf
	1	-	Latest	31 October 2022	6.3 Environmental Statement Appendix 10.6 - Preliminary Risk Assessment Report.pdf
	1	-	Latest	31 October 2022	6.3 Environmental Statement Appendix 10.7 - East Tilbury Landfill Risk Assessment.pdf
	1	-	-		
	1	-			
	1	-			
	1	-			
.3	1	-			
	1 1 1 1 1 1 1 1 1		Latest Latest Latest Latest Latest Latest Latest Latest	31 October 2022	6.3 Environmental Statement Appendix 10.6 - Preliminary Risk Assessment Report.pdf

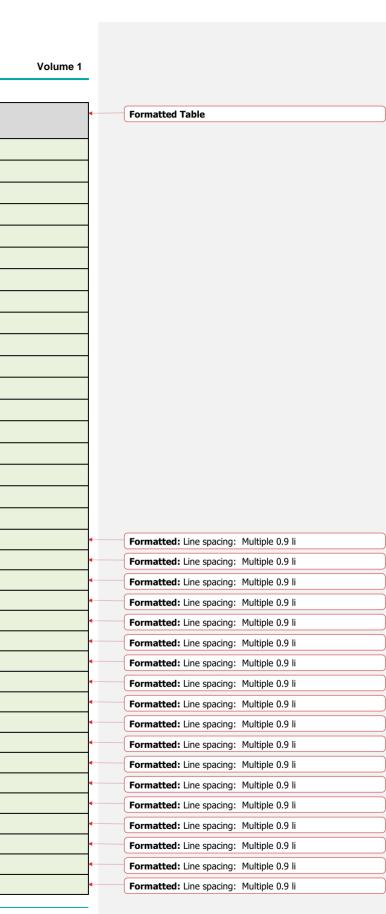
Formatted	on Submission Date Document Title	Submission Date	Version	PINS Ref	Rev No.	
-	31 October 2022 6.3 Environmental Statement Appendix 10.11 - Remediation Options Appraisal and Outline Remediation Strategy.pdf	31 October 2022	Latest	-	1	
-			Latest	-	1	
-			Latest	-	1	
			Latest	-	1	
			Latest	-	1	
			Latest	-	1	
			Latest	-	1	
			Latest	-	1	
			Latest	-	1	
			Latest	-	1	
			Latest	-	1	
			Latest	-	1	
			Latest		1	
			Latest	-	1	
-			Latest	-	1	
			Latest		1	
			Latest		1	
			Latest		1	
			Latest	-	1	
			Latest		' 1	
			Latest		1	
-			Latest		1	
-			Latest		1	
			Latest		1	
			Latest		1	
			Latest		1	
			Latest		1	
			Latest		1	
			Latest	-	1	
			Latest		1	
				-	1	
			Latest	-	1	
			Latest	-	1	
			Latest Latest		1	

Formatted Table		ite Doc	Submission Date	Version	PINS Ref	Rev No.	oc No.
	nt - Part 9.pdf	2 6.3	31 October 2022	Latest	-	1	3
	nt - Part 9 Annex A.pdf	2 6.3	31 October 2022	Latest	-	1	3
	nt - Part 9 Annex B.pdf	2 6.3	31 October 2022	Latest	-	1	3
	nt - Part 9 Annex C.pdf	2 6.3	31 October 2022	Latest	-	1	3
	nt - Part 9 Annex D.pdf	2 6.3 1	31 October 2022	Latest	-	1	3
	nt - Part 9 Annex E.pdf	2 6.3	31 October 2022	Latest	-	1	3
	nt - Part 9 Annex F.pdf	2 6.3	31 October 2022	Latest	-	1	3
	nt - Part 9 Annex G.pdf	2 6.3	31 October 2022	Latest	-	1	3
	nt - Part 9 Annex H.pdf	2 6.3	31 October 2022	Latest	-	1	3
	nt - Part 10.pdf		31 October 2022	Latest	-	1	3
	ective Assessment.pdf	2 6.3	31 October 2022	Latest	-	1	3
	e Water Environment Legislation and Policy.pdf	2 6.3	31 October 2022	Latest	-	1	3
	d Policy.pdf	2 6.3	31 October 2022	Latest	-	1	3
	seline.pdf	2 6.3	31 October 2022	Latest	-	1	3
	pacts and Effects.pdf	2 6.3 1	31 October 2022	Latest	-	1	3
	nents.pdf	2 6.3 1	31 October 2022	Latest	-	1	3
	nents.pdf	2 6.3 1	31 October 2022	Latest	-	1	3
	sessment Legislation and Policy.pdf	2 6.3 1	31 October 2022	Latest	-	1	3
		2 6.4 1	31 October 2022	Latest	-	1	1
	nent to Inform an Appropriate Assessment.pdf	2 6.5 1	31 October 2022	Latest	-	1	5
	g Matrices (CONFIDENTIAL).pdf	2 6.5 1	31 October 2022	Latest	-	1	5
		2 6.6	31 October 2022	Latest	-	1	6
		2 6.7 0	31 October 2022	Latest	-	1	7
	LEMP Terms of Reference.pdf	2 6.7 0	31 October 2022	Latest	-	1	7
	Proposed S193 Public Access Land in the Orsett Fen.pdf	2 6.7 0	31 October 2022	Latest	-	1	7
	Management Matrix.pdf	2 6.7 0	31 October 2022	Latest	-	1	7
		•	•	S	ocument	Other D	olume 7
		2 7.1	31 October 2022	Latest	-	1	1
		2 7.2	31 October 2022	Latest	-	1	2
	ational Networks (NPSNN) Accordance Table.pdf	2 7.2	31 October 2022	Latest	-	1	2
	Energy Infrastructure Accordance Tables.pdf	2 7.2	31 October 2022	Latest	-	1	2
	df	2 7.2	31 October 2022	Latest	-	1	2
		2 7.2	31 October 2022	Latest	-	1	2
		2 7.2	31 October 2022	Latest	-	1	2

Doc No.	Rev No.	PINS Ref	Version	Submission Date	Document Title	
7.2	1	-	Latest	31 October 2022	7.2 Planning Statement Appendix F Kent Downs Area of Outstanding Natural Beauty.pdf	
7.2	1	-	Latest	31 October 2022	7.2 Planning Statement Appendix G Private Recreational Facilities.pdf	
7.2	1	-	Latest	31 October 2022	7.2 Planning Statement Appendix H Green Infrastructure Study.pdf	
7.2	1	-	Latest	31 October 2022	7.2 Planning Statement Appendix I Carbon strategy and policy alignment.pdf	
7.3	1	-	Latest	31 October 2022	7.3 Section 106 Agreements - Heads of Terms.pdf	
7.4	1	-	Latest	31 October 2022	7.4 Project Design Report Part A - Introduction and Project Background.pdf	
7.4	1	-	Latest	31 October 2022	7.4 Project Design Report Part B - Policy Context and Project Design Process.pdf	
7.4	1	-	Latest	31 October 2022	7.4 Project Design Report Part C - Design Rationale.pdf	
7.4	1	-	Latest	31 October 2022	7.4 Project Design Report Part D - General Design South of the River.pdf	
7.4	1	-	Latest	31 October 2022	7.4 Project Design Report Part D - General Design North of the River - Tilbury to the A13 Junction.pdf	
7.4	1	-	Latest	31 October 2022	7.4 Project Design Report Part D - General Design North of the River - North of the A13 Junction to the M25.pdf	
7.4	1	-	Latest	31 October 2022	7.4 Project Design Report Part E - Design for Walkers, Cyclists and Horse Riders.pdf	
7.4	1	-	Latest	31 October 2022	7.4 Project Design Report Part F - Structures and Architecture.pdf	
7.4	1	-	Latest	31 October 2022	7.4 Project Design Report Part G - Design Evolution.pdf	
7.4	1	-	Latest	31 October 2022	7.4 Project Design Report Part H - References and Appendices.pdf	
7.5	1	-	Latest	31 October 2022	7.5 Design Principles.pdf	
7.6	1	-	Latest	31 October 2022	7.6 Road User Charging Statement.pdf	
7.7	1	-	Latest	31 October 2022	7.7 Combined Modelling and Appraisal Report.pdf	
7.7	1	-	Latest	31 October 2022	7.7 Combined Modelling and Appraisal Report - Appendix A - Transport Data Package.pdf	
7.7	1	-	Latest	31 October 2022	7.7 Combined Modelling and Appraisal Report - Appendix B - Transport Model Package.pdf	
7.7	1	-	Latest	31 October 2022	7.7 Combined Modelling and Appraisal Report - Appendix B - Transport Model Package Annexes.pdf	
7.7	1	-	Latest	31 October 2022	7.7 Combined Modelling and Appraisal Report - Appendix C - Transport Forecasting Package.pdf	
7.7	1	-	Latest	31 October 2022	7.7 Combined Modelling and Appraisal Report - Appendix C - Transport Forecasting Package Annexes.pdf	
7.7	1	-	Latest	31 October 2022	7.7 Combined Modelling and Appraisal Report - Appendix D - Economic Appraisal Package - Appraisal Summary Table Report.pdf	
7.7	1	-	Latest	31 October 2022	7.7 Combined Modelling and Appraisal Report - Appendix D - Economic Appraisal Package - Distributional Impact Appraisal Report.pdf	
7.7	1	-	Latest	31 October 2022	7.7 Combined Modelling and Appraisal Report - Appendix D - Economic Appraisal Package - Economic Appraisal Report.pdf	
7.7	1	-	Latest	31 October 2022	7.7 Combined Modelling and Appraisal Report - Appendix D - Economic Appraisal Package - Level 3 Wider Economic Impacts Report.pdf	
7.8	1	-	Latest	31 October 2022	7.8 Traffic Forecasts Non-Technical Summary.pdf	
7.9	1	-	Latest	31 October 2022	7.9 Transport Assessment.pdf	
7.9	1	-	Latest	31 October 2022	7.9 Transport Assessment Appendix A Public Rights of Way.pdf	
7.9	1	-	Latest	31 October 2022	7.9 Transport Assessment Appendix B Journey Time Changes 2030.pdf	
7.9	1	-	Latest	31 October 2022	7.9 Transport Assessment Appendix C Journey Time Changes 2045.pdf	
7.9	1	-	Latest	31 October 2022	7.9 Transport Assessment Appendix D Scale of Impacts Maps.pdf	
7.9	1	-	Latest	31 October 2022	7.9 Transport Assessment Appendix E Construction Traffic Assessment Supporting Information.pdf	
7.9		-	Latest	31 October 2022	7.9 Transport Assessment Appendix F Wider Network Impacts Management and Monitoring Policy Compliance.pdf	
7.9	1	-	Latest	31 October 2022	7.9 Transport Assessment Appendix G Construction Percentage Change in Flows by Phase.pdf	

Planning Inspectorate Scheme Ref: TR010032 Application Document Ref: TR010032/APP/1.4 DATE: December 2022

Uncontrolled when printed – Copyright © 2022 National Highways Limited – all rights reserved



Doc No.	Rev No.	PINS Ref	Version	Submission Date	Document Title		Formatted Table
7.9	1	-	Latest	31 October 2022	7.9 Transport Assessment Appendix H Construction Journey Time Maps.pdf	•	Formatted: Line spacing: Multiple 0.9 li
7.9	1	-	Latest	31 October 2022	7.9 Transport Assessment Appendix I Policy Compliance.pdf		Formatted: Line spacing: Multiple 0.9 li
7.10	1	-	Latest	31 October 2022	7.10 Health and Equalities Impact Assessment.pdf		Formatted: Line spacing: Multiple 0.9 li
7.10	1	-	Latest	31 October 2022	7.10 Health and Equalities Impact Assessment - Appendix A - Policy and Strategy Context.pdf	•	Formatted: Line spacing: Multiple 0.9 li
7.10	1	-	Latest	31 October 2022	7.10 Health and Equalities Impact Assessment - Appendix B - National Highways EqIA Screening Template.pdf		Formatted: Line spacing: Multiple 0.9 li
7.10	1	-	Latest	31 October 2022	7.10 Health and Equalities Impact Assessment - Appendix C - Baseline.pdf		Formatted: Line spacing: Multiple 0.9 li
7.10	1	-	Latest	31 October 2022	7.10 Health and Equalities Impact Assessment - Appendix D - National Grid Electric and Magnetic Field Report.pdf		Formatted: Line spacing: Multiple 0.9 li
7.11	1	-	Latest	31 October 2022	7.11 Sustainability Statement.pdf		Formatted: Line spacing: Multiple 0.9 li
7.12	1	-	Latest	31 October 2022	7.12 Wider Network Impacts Management and Monitoring Plan.pdf	4	Formatted: Line spacing: Multiple 0.9 li
7.13	1	-	Latest	31 October 2022	7.13 Framework Construction Travel Plan.pdf	4	Formatted: Line spacing: Multiple 0.9 li
7.14	1	-	Latest	31 October 2022	7.14 Outline Traffic Management Plan for Construction.pdf	4	Formatted: Line spacing: Multiple 0.9 li
7.15	1	-	Latest	31 October 2022	7.15 Preliminary Navigational Risk Assessment.pdf	4	Formatted: Line spacing: Multiple 0.9 li
7.16	1	-	Latest	31 October 2022	7.16 Community Impact Report.pdf	4	Formatted: Line spacing: Multiple 0.9 li
7.17	1	-	Latest	31 October 2022	7.17 Interrelationship with other Nationally Significant Infrastructure Projects and Major Development Schemes.pdf	4	Formatted: Line spacing: Multiple 0.9 li
7.18	1	-	Latest	31 October 2022	7.18 Workers Accommodation Report.pdf		Formatted: Line spacing: Multiple 0.9 li
7.19	1	-	Latest	31 October 2022	7.19 Carbon and Energy Management Plan.pdf		Formatted: Line spacing: Multiple 0.9 li
7.20	1	-	Latest	31 October 2022	7.20 Benefits and Outcomes Document.pdf		Formatted: Line spacing: Multiple 0.9 li
7.21	1	-	Latest	31 October 2022	7.21 Stakeholder Actions and Commitments Register.pdf	4	Formatted: Line spacing: Multiple 0.9 li

Volume 1

If you need help accessing this or any other National Highways information, please call **0300 123 5000** and we will help you.

© Crown copyright 2022

You may re-use this information (not including logos) free of charge in any format or medium, under the terms of the Open Government Licence. To view this licence:

visit www.nationalarchives.gov.uk/doc/opengovernment-licence/

write to the Information Policy Team, The National Archives, Kew, London TW9 4DU, or email psi@nationalarchives.gsi.gov.uk.

Mapping (where present): © Crown copyright and database rights 2022 OS 100030649. You are permitted to use this data solely to enable you to respond to, or interact with, the organisation that provided you with the data. You are not permitted to copy, sub-licence, distribute or sell any of this data to third parties in any form.

If you have any enquiries about this publication email info@nationalhighways.co.uk or call 0300 123 5000*.

Calls to 03 numbers cost no more than a national rate call to an 01 or 02 number and must count towards any nclusive minutes in the same way as 01 and 02 calls.

These rules apply to calls from any type of line including mobile, BT, other fixed line or payphone. Calls may be recorded or monitored.

Printed on paper from well-managed forests and other controlled sources when issued directly by National Highways.

Registered office Bridge House, 1 Walnut Tree Close, Guildford GU1 4LZ

National Highways Company Limited registered in England and Wales number 09346363